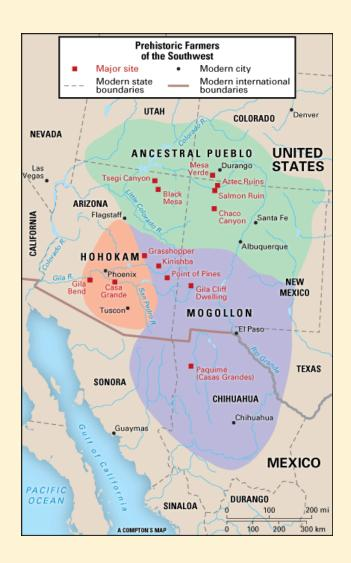
## Art of the United States

Wednesday, September 4, 2024

Bjelajac/Chapter 1: The Invention and Mapping of America, 1492-1760



Pre-Columbian Shoshone culture, *Petroglyph ("Map Rock")*, c. 1400 C.E. (?). Basalt boulder. Near Hot Springs, Idaho.




Map of Prehistoric Cultures of the Southwest Central Americas (Hohokam, Pueblo/Anasazi, & Mogollon): Farming Sites & Settlements

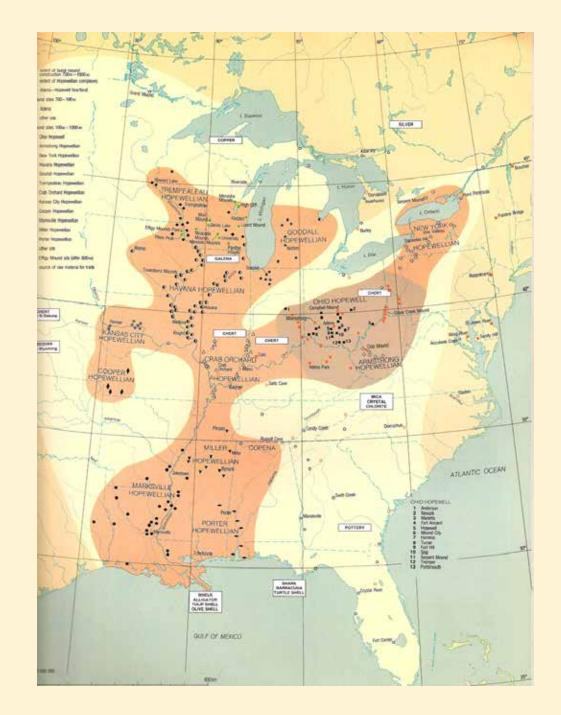




Left: Pueblo culture, *Pueblo Bonito*, 900-1150 C.E. Chaco Canyon, New Mexico. Right: Pueblo culture, *Great Kiva, near Pueblo Bonito*, 900-1150 C.E. Chaco Canyon, New Mexico, USA.




Pueblo culture, *Cliff Palace, Courtyards & Kivas*, c. 1250 C.E. Mesa Verde, Colorado.



Map of Hopewell & Mississippian Cultures in North America.



Mississippian culture, *Monk's Mound*, c. 900-1200 C.E. Cahokia, Illinois.



Mississippian or Hopewell culture, *Great Serpent Mound*, c. 200 B.C.E.-400 C.E. or 1070 C.E. Hopewell, Ohio.





Left: Ohio Hopewell culture, *Hand shape*, 200 B.C.E.-400 C.E. Sheet mica. Right: Mississippian or Spiro culture, *Gorget or neck pendant*, c. 1200-1350. Shell.

Map of North American Indian Cultures





Johannes Stradanus, Amerigo Vespucci Awakens a Sleeping America (from Nova Reperta, Antwerp), 1600. Engraving.






Left: Map of Early American Indian Cultures in Florida. Right: Jacques Le Moyne de Morgues, *René de Laudonnière and the Indian Chief Athore Visit Ribaut's Column*, 27 June 1564. Gouache & metallic inks on vellum.

Thir greenewer The lines remove the Tombe of their Herounds SECOTON-A Commony in their progress of principle collings and lines compa-above posts sommet in the ingest like chang famo.

John White, *The Village of Secoton*, c. 1585. Watercolor on paper.



Robert Vaughan, "Ould Virginia" (from John Smith, The General Historie of Virginia, New-England, and the Summer Isles), 1624. Engraving.



Unknown artist, Indian Fort, "The figure of the Indians' fort or Palisado in New England and the maner of destroying by Captayne Underhill and Captayne Mason" (from News from America; or a new discoverie of New England, London), 1638. Engraving.




Simon van de Passe, *Pocahantas*, c. 1616. Engraving.





After John Verelst, (Left) *Etow Oh Koam, King of the River Nation,* (Right) *Ho Nee Yeath Taw No Row, King of the Generethgarish,* 1710. Mezzotint.





Gustavus Hesselius, (Left) *Tishcohan,* (Right) *Lapowinsa,* 1735. Oil on canvas.





Left: Benjamin West, *The Savage Chief (The Indian Family)*, c. 1761. Oil on canvas. Right: Giovanni Battisa Piranesi, *Apollo Belvedere* (Roman copy, c. 120-140 C.E., after Leochares, c. 350-325 B.C.E.), 1783. Etching.